FORM A - AREA

MASSACHUSETTS HISTORICAL COMMISSION MASSACHUSETTS ARCHIVES BUILDING 220 MORRISSEY BOULEVARD BOSTON, MASSACHUSETTS 02125

Photograph



Assessor's Sheets USGS Quad Area Letter Form Numbers in Area

71, 78

Boston North

AU

1028, 1030, 1037, 1047, 1061

Town/City: Lexington

Place (neighborhood or village): North Lexington

Name of Area: Lexington Manor

Present Use: residential

Construction Dates or Period: c.1925-1945+

Overall Condition: fair to good

Major Intrusions and Alterations:

a few over-scaled new dwellings

Acreage: 100+

Recorded by: Lisa Mausolf

Organization: Lexington Historical Commission

Date (month/year): March 2010

Locus Map



see continuation sheet

LEXINGTON

LEXINGTON MANOR

MASSACHUSETTS HISTORICAL COMMISSION 220 Morrissey Boulevard, Boston, Massachusetts 02125

Area Letter	Form Nos.
AU	

Recommended for listing in the National Register of Historic Places. If checked, you must attach a completed National Register Criteria Statement form.	

ARCHITECTURAL DESCRIPTION

Describe architectural, structural and landscape features and evaluate in terms of other areas within the community.

Located in North Lexington, east of Bedford Street and south of Rt. 128, the Lexington Manor neighborhood offers a panorama of the architectural styles that were popular in the early 20th century. Most of the dwellings are 1½- to 2-stories in height and of wood frame construction. A few display brick veneers or stuccoed exteriors (10 Williams Road and 75 Simonds Road) but most are clad in wood or have been covered in siding. The lot sizes average .25 to .33 acre and the streets are lined by trees. Most of the houses are set relatively close to each other and the street giving the neighborhood a fairly uniform, compact streetscape which is seen in few Lexington neighborhoods. In recent years, there has been some infill construction (some replacing earlier houses) which is not in scale with the original neighborhood. Several structures – 297 Bedford Street (1835) and 331 Bedford Street (c.1795) were already in place when the subdivision was laid out in the early 20th century. Another, 16 Williams Road, was moved to its present site c.1950 (see individual inventory forms for these three structures).

Approximately 170 buildings in the neighborhood were constructed between the early 1920s and the opening of World War II. Another 125 or so were constructed after 1942 and are sprinkled on what were vacant lots throughout the subdivision. An undated (c.1924) advertising brochure shows the variety of house designs which were available to early interested buyers. Many of these are still recognizable in the neighborhood today (see continuation sheet for brochure and current photos for comparison).

About 15 of the houses which were first constructed at the Manor can be described as bungalows. These include gablefront versions (311 Bedford Street and 30 Eaton Street) as well as lesser numbers with hip roofs (45 Harding Road). There are at least three – 25 Harding Road, 7 Dee Road and 52 Gleason Road – that have clipped gables or jerkinhead roof profiles on their side gables. (The house at 25 Harding Road is included in the c.1925 advertising brochure). The side-gabled bungalow is the largest subcategory and includes several with large front porches (37 Bertwell Road). One of the more unique house designs in the neighborhood, also featured in the brochure, was a side-gabled cottage with a recessed front porch supported by square posts. The design also featured an exterior chimney and front shed dormer. Examples of this house type include 12 Eaton Road (see photo), 23 Eaton Road, 9 Nichols Road, and 74 Simonds Road. Other variations on the side-gabled bungalow are visible at 69 & 75 Bertwell Road, 8 Dee Road, and 20 Simonds Road. The house at 65 Gleason Road is a slightly larger, two-story, side-gabled Craftsman dwelling with exposed rafters.

The two-story, box-like Four Square-style dwelling is represented by a handful of dwellings including 285 Bedford Street, 301 Bedford Street, 321 Bedford Street, 46 Harding Road, 60 Harding Road and 81 Gleason Road. The Dutch Colonial dwellings, identified by its omnipresent gambrel roof is represented by at least fifteen houses including 19, 36 & 51 Bertwell Road; 15, 53 & 58 Dexter Road; 9 Fuller Road; 14, 27, 40, 47 & 54 Harding Road; and 3 Williams Road. The house at 54 Simonds Road (see photo) appears to be that included in the advertising brochure. Another unique version of the Dutch Colonial is the house at 293 Bedford Street which has a gambrel centered on the façade in addition to the side gambrel form. It was featured in the brochure and has seen few alterations since that time (see photo).

Throughout the neighborhood there are many other variations on the Colonial Revival style, which increased in popularity in the 1930s. The house at 100 Simonds Road (1932) is an interesting example of a brick ended Colonial Revival while 31 Bertwell Road displays a total brick exterior. Other notable houses of the period include the large Garrison Colonial at 97 Blake Road (1934) and a more modest Garrison at 32 Bertwell Road. Good examples of the Cape Cod house form are visible at 26 Bertwell Road and at 88 Simonds Road (1931). The house at 7 Dexter Road (1926) is a highly original

LEXINGTON

LEXINGTON MANOR

MASSACHUSETTS HISTORICAL COMMISSION 220 Morrissey Boulevard, Boston, Massachusetts 02125

Area Letter	Form Nos.
AU	

brick Tudor Revival residence constructed of tapestry brick with a broad clipped gable roof. A Tudor Revival influence is also evident in more modest dwellings such as 86 Gleason Road.

HISTORICAL NARRATIVE

Explain historical development of the area. Discuss how this relates to the historical development of the community.

The Lexington Manor neighborhood in North Lexington was developed by the Lexington Building Trust beginning in the early 1920s. A piece of land containing about 100 acres, bounded by Bedford, North Hancock, Grove and Burlington Streets, was divided into house lots in February 1921. The layout of roads was approved on September 24, 1923. In 1924 the "Crescent Manor" building was erected at the corner of Bedford Street and North Hancock Street. The building was designed to contain stores as well as the office of the Lexington Building Trust. For many years it also contained a gas station. The original plan laid out lots on Bedford Street, Harding Road, Gleason Road, Dexter Road, Bertwell Road, Williams Road, Simonds Road, Fuller Road and Dee Road. Subsequent amendments resulted in the establishment of Eaton Road, Blake Road, Nichols Road, Preston Road,

An undated promotional brochure published by the Lexington Building Trust indicates that lots could be purchased for just 10% down and 36 monthly installments with no taxes or interest during the first two years. The development was located on a bus line and was a four minute walk from the railroad station, making it attractive to middle class families. It was also located close to the Parker School. Plans filed at the Middlesex County Registry of Deeds indicate that the layout of the roads took shape between 1924 and 1926. By 1927 there were approximately fifty homes scattered in the Manor Section east of Bedford Street and south of Williams Road. Despite the Depression, an additional forty or so houses had been constructed by 1935. The subdivision continued to take shape in the late 1930s and additional sections were laid out including Blake Road. Construction continued to take place on vacant lots throughout the neighborhood into the 1950s. Additional infill has taken place in recent years and in a few cases original Manor homes have been replaced by larger dwellings (examples include the demolition of 14 Bertwell Road).

BIBLIOGRAPHY and/or REFERENCES

Kelley, Beverly Allison. Lexington: A Century of Photographs. Lexington Historical Society, 1980.

Lexington Building Trust, "Lexington Manor Homes", undated brochure. [Lexington Historical Society & Cary Memorial Library].

Lexington Directories, various dates.

Lexington Town Reports, various dates.

Middlesex County Registry of Deeds, Cambridge, Mass. Plan Book 343, Plan 1 (1924); Plan Book 360, Plan 14 (1925); Plan Book 378, Plan 38 (1926); Book 6132, Page 28 (1937).

Sanborn Insurance Maps, Lexington, 1927, 1935. Microfilm.

Worthen, Edwin B. A Calendar History of Lexington, Massachusetts, 1620-1946.

Area Letter Form Nos.

Δ	П	
	•	

MASSACHUSETTS HISTORICAL COMMISSION 220 Morrissey Boulevard, Boston, Massachusetts 02125

LEXINGTON MANOR

Where Every Purchaser, Proud of His Purchase, Brings His Friends











LEXINGTON BUILDING TRUST

Cor. Bedford and No. Hancock Sts., Lexington, Mass.

Telephone 0499 P. O. Box D

MASSACHUSETTS HISTORICAL COMMISSION 220 Morrissey Boulevard, Boston, Massachusetts 02125

Area Letter Form Nos.

Lexington Manor

HAVE YOU EVER longed for, ever wanted an ideal home of your own? The great opportunity is now yours in this special offering of Home Sites for home folks at Lexington Manor.



Come and select your Home Site in Lexington Manor. We will help you own your home. Small first payment, reasonable monthly payments. Low prices easy terms.


Homes financed for purchasers.

If you wish to build we will help you.

One of the beautiful residences on our property, on the bus line Bedford Street, 4 minutes to R. R. Station.

REMEMBER! Where Lexington Manor lies your home investment multiplies. We will finance your home for a small payment down.

You owe it to your children to own your home, where you can be independent. Stop buying houses for Landlords. Start owning your home. You can make your rent money pay for your home in Lexington Manor.



Parker School, Bedford Street, directly opposite property.

MASSACHUSETTS HISTORICAL COMMISSION 220 Morrissey Boulevard, Boston, Massachusetts 02125

Area Letter Form Nos.


AU	

Location of Property

LEXINGTON MANOR consists of 100 acres and is bounded by Bedford, No. Hancock, Grove and Burlington Streets.

Choice Lots, Healthful Location, all high dry land, 283 feet above sea level, higher than Bunker Hill Monument, but no hill to climb.

Streets are all 50 feet wide. Every lot has 60 feet of frontage or more.



Picture of group of stores constructed by the Lexington Building Trust. These stores have been carefully designed to be in keeping with the residential properties in this section and will not detract from the appearance of the new houses to be erected. The plot on which these stores are built is the only plot which is not restricted against business buildings. Our office is located in this building, cor. Bedford and North Hancock Sts.

Wise restrictions assure you of a permanently good neighborhood.

The Town of Lexington Zoning System governs our property.

Zoning is the only permanent restriction. Zoning is done to protect property from fire, noise, dust, fumes and smoke, and from annoyance and danger coming into residential areas, with stores, factories, garages and similar enterprises. Hence owners are solid for zoning because they want their homes to be permanently protected.

LOTS ARE REASONABLY PRICED

OUR LIBERAL PURCHASE PLAN

10% down and 36 monthly payments will secure you a lot, and our sickness and unemployment provisions protect your interest. We also, without cost to the purchaser, furnish our Special Life Insurance Policy on your life for \$1000 during payment period. No taxes or interest during first two years.

Electric lights and metropolitan water. Bus line passes property on Bedford Street. Four minutes walk to R. R. Station.

LEXINGTON

LEXINGTON MANOR

MASSACHUSETTS HISTORICAL COMMISSION 220 MORRISSEY BOULEVARD, BOSTON, MASSACHUSETTS 02125

Area Letter Form Nos.

AU

I displicates. Confices 1101 man.
120 ACRES OF HOME SITES AT
Lexington Manor
Building lots of liberal size They may be purchased for small monthly payments The location is unsurpassed
LEXINGTON BUILDING TRUST MANOR CRESCENT, LEXINGTON, MASS.
Tel. 0499 Lex.

Source: 1924 Directory

220 Morrissey Boulevard, Boston, Massachusetts 02125

MASSACHUSETTS HISTORICAL COMMISSION

LEXINGTON

LEXINGTON MANOR

Area Letter Form Nos.



Manor Crescent (no longer extant)

Source: Beverly Allison Kelly, Lexington: A Century of Photographs, p. 32.

LEXINGTON

LEXINGTON MANOR

MASSACHUSETTS HISTORICAL COMMISSION 220 MORRISSEY BOULEVARD, BOSTON, MASSACHUSETTS 02125

Area Letter	Form Nos.
AU	

Lexington Manor Data Sheet

Note: Those in **bold** were constructed during early phase (pre 1942)

MHC#	Address	Style	Est. Date
1651	285 Bedford St.	Four Square	1920 (by 1927)
1652	289 Bedford St.	Cape Cod	1940
1653	293 Bedford St.	Colonial Revival	c.1920 (by 1927)
1654	301 Bedford St.	Four Square	1927 (by 1927)
1655	305 Bedford St.	Craftsman	1926 (by 1927)
1656	307 Bedford St.	Colonial Revival	1930 (betw. 1927 & 1935)
1657	311 Bedford St.	Bungalow	c.1920 (by 1927)
1028	315 Bedford St.	Craftsman Colonial	1924 (by 1927)
1658	321 Bedford St.	Craftsman	1921 (by 1927)
1659	323 Bedford St.	Gablefront	c.1930 (betw. 1927 & 1935)
1660	325 Bedford St.	Side Gable	1929 (betw. 1927 & 1935)
1661	339 Bedford St.	Cape Cod	1942
1662	341 Bedford St.	Cape Cod	1940
1663	8 Bertwell Rd.	Cape	1933 (betw. 1927 & 1935)
1664	12 Bertwell Rd.	Colonial Revival	1928 (betw. 1927 & 1935)
	14 Bertwell Rd.		2002
	17 Bertwell Rd.		1950?
1665	18 Bertwell Rd.	Cape/Bungalow	1935
1666	19 Bertwell Rd.	Dutch Colonial	1917? (by 1927)
1667	20 Bertwell Rd.	Colonial Revival	1932 (betw. 1927 & 1935)
1668	23 Bertwell Rd.	Colonial Revival	1931 (betw. 1927 & 1935)
1669	26 Bertwell Rd.	Cape	1935 (betw. 1927 & 1935)
1670	31 Bertwell Rd.	Brick Colonial Revival	1931 (betw. 1927 & 1935)
1671	32 Bertwell Rd.	Garrison Colonial	1935 (betw. 1927 & 1935)
1672	36 Bertwell Rd.	Dutch Colonial	1926 (by 1927)
1673	37 Bertwell Rd.	Bungalow	1924 (by 1927)
1674	42 Bertwell Rd.	Dutch Colonial	1924 (by 1927)
1675	43 Bertwell Rd.	Colonial Revival	1929 (betw. 1927 & 1935)
1676	44 Bertwell Rd.	Colonial Revival (alt.)	1928 (betw. 1927 & 1935)
1677	51 Bertwell Rd.	Dutch Colonial	1924 (by 1927)
	55 Bertwell Rd.	Colonial Revival	1950?
	60 Bertwell Rd.	Ranch/Contemporary	1947
	64 Bertwell Rd.	Cape Cod	1953
1678	65 Bertwell Rd.		c.1920 (by 1927)
	68 Bertwell Rd.	Ranch	1951
1679	69 Bertwell Rd.	Bungalow	1924 (by 1927)
	72 Bertwell Rd.	Cape Cod	1952
1680	75 Bertwell Rd.	Bungalow	1926 (by 1927)

LEXINGTON

LEXINGTON MANOR

Area Letter	Form Nos.
-------------	-----------

AU	
----	--

1681	76 Bertwell Rd.	Cape Cod	1941
1682	78 Bertwell Rd.	Colonial Revival	1940
	79 Bertwell Rd.	Split Entry	1960
1683	83 Bertwell Rd.	Colonial Revival	1940
1684	84 Bertwell Rd.	Cape Cod	1938
1685	100 Bertwell Rd.	Cape Cod	1940
1686	101 Bertwell Rd.	Cape Cod	1931 (betw. 1927 & 1935)
1687	104 Bertwell Rd.	Cape Cod	1940
1688	108 Bertwell Rd.	Cape Cod	1938
	112 Bertwell Rd.	Ranch	1950
	36 Blake Rd.	Brick Colonial	1943
	39 Blake Rd.	Cape	1950
	40 Blake Rd.		1984
1689	48 Blake Rd.	Cape	1941
1690	51 Blake Rd.	Cape	1941
	54 Blake Rd.	Саре	1948
1691	57 Blake Rd.	Cape	1941
	58 Blake Rd.	Col. Revival	1943
	60 Blake Rd.	Cottage	1947
	65 Blake Rd.	Col. Revival	1943
	66 Blake Rd.	Garrison Colonial	1943
	70 Blake Rd.	Col. Revival	1981
1692	73 Blake Rd.	Cape	1940
1037	76 Blake Rd.	Col. Revival	1938
	85 Blake Rd.	Garrison Col.	1948
	90 Blake Rd.	Cape	1947
1693	91 Blake Rd.	Cape	1935
	96 Blake Rd.	Cape	1945
1694	97 Blake Rd.	Col. Revival	1934
	99 Blake Rd.		1997
	106 Blake Rd.	Cape	1948
1695	118 Blake Rd.	Brick Colonial	1931
1696	123 Blake Rd.	Garrison Col.	1933
1697	127 Blake Rd.	Col. Revival	1939
	1 Dee Rd.	Colonial Revival	2006?
	3 Dee Rd.	Garrison Colonial	1946
1698	7 Dee Rd.	Bungalow	1921 (by 1927)
1699	8 Dee Rd.	Bungalow	1924 (by 1927)
1700	11 Dee Rd.	Colonial Revival	1924 (by 1927)
	15 Dee Rd.	Саре	1946
	16 Dee Rd.	Garrison Colonial	1946
1701	6 Dexter Rd.	Cape	1935 (betw. 1927 & 1935)
1 40	l = n . n .	T. J. D	1926
1047 1702	7 Dexter Rd. 10 Dexter Rd.	Tudor Revival Colonial Revival	1920 1933 (betw. 1927 & 1935)

LEXINGTON

LEXINGTON MANOR

Area Letter	Form Nos.

ΛII	
AU	

11 Dexter Rd.	Dutch Colonial	1925 (by 1927)
14 Dexter Rd.	Cape/Cottage	1931 (betw. 1927 & 1935)
15 Dexter Rd.	Dutch Colonial	1924 (by 1927)
18 Dexter Rd.	Colonial Revival	1940
19 Dexter Rd.	Gablefront cottage	1923 (by 1927)
22 Dexter Rd.	Tudor Revival	1928 (betw. 1927 & 1935)
23 Dexter Rd.	Garrison Colonial	betw. 1927 & 1935
28 Dexter Rd.	Garrison Colonial	1948
29 Dexter Rd.	Саре	1949
30 Dexter Rd.	Garrison Colonial	1962
33 Dexter Rd.	Gablefront cottage	c.1920 (by 1927)
35 Dexter Rd.	Colonial Revival	1931 (betw. 1927 & 1935)
38 Dexter Rd.	Garrison Colonial	1968
49 Dexter Rd.		c.1990
50 Dexter Rd.	Split Level	1959
51 Dexter Rd.	Colonial Revival	1928? (betw. 1927 & 1935)
52 Dexter Rd.	Dutch Col. (gambrel	1938
	front)	
53 Dexter Rd.	Dutch Colonial	1929 (betw. 1927 & 1935)
57 Dexter Rd.	Cape	1941
58 Dexter Rd.	Dutch Colonial	c.1925 (by 1927)
61 Dexter Rd.		1950
62 Dexter Rd.	Cape	1948
	1	1956
		1952
	Cape	1949
4 Eaton Rd.		1948
7 Eaton Rd.		1921 (by 1927)
10 Eaton Rd.		1930 (betw. 1927 & 1935)
11 Eaton Rd.	-	1940
12 Eaton Rd.		c.1925 (by 1927)
16 Eaton Rd.	Garrison	1957
19 Eaton Rd.	Cape	c.1935
20 Eaton Rd.	Garrison	1956
22 Eaton Rd.	Multi-Level	1958
	Bungalow	1926 (by 1927)
27 Eaton Rd.	Ranch	1951
27 Eaton Rd.		1951 1948
	Ranch Cape Bungalow	
27 Eaton Rd. 28 Eaton Rd.	Cape Bungalow	1948
27 Eaton Rd. 28 Eaton Rd. 30 Eaton Rd. 31 Eaton Rd.	Cape Bungalow Cape	1948 1931 (betw. 1927 & 1935) 1950
27 Eaton Rd. 28 Eaton Rd. 30 Eaton Rd. 31 Eaton Rd. 34 Eaton Rd.	Cape Bungalow Cape Garrison	1948 1931 (betw. 1927 & 1935) 1950 1938
27 Eaton Rd. 28 Eaton Rd. 30 Eaton Rd. 31 Eaton Rd.	Cape Bungalow Cape	1948 1931 (betw. 1927 & 1935) 1950
	15 Dexter Rd. 18 Dexter Rd. 19 Dexter Rd. 22 Dexter Rd. 23 Dexter Rd. 29 Dexter Rd. 30 Dexter Rd. 30 Dexter Rd. 35 Dexter Rd. 36 Dexter Rd. 37 Dexter Rd. 38 Dexter Rd. 39 Dexter Rd. 39 Dexter Rd. 39 Dexter Rd. 30 Dexter Rd. 31 Dexter Rd. 32 Dexter Rd. 33 Dexter Rd. 34 Dexter Rd. 35 Dexter Rd. 36 Dexter Rd. 37 Dexter Rd. 38 Dexter Rd. 39 Dexter Rd. 30 Dexter Rd. 30 Dexter Rd. 30 Dexter Rd. 31 Dexter Rd. 32 Dexter Rd. 33 Dexter Rd. 34 Dexter Rd. 35 Dexter Rd. 36 Dexter Rd. 37 Dexter Rd. 38 Dexter Rd. 39 Dexter Rd. 30 Dexter Rd. 30 Dexter Rd. 31 Dexter Rd. 32 Dexter Rd. 33 Dexter Rd. 34 Dexter Rd. 35 Dexter Rd. 36 Dexter Rd. 36 Dexter Rd. 37 Dexter Rd. 38 Dexter Rd. 39 Dexter Rd. 30 Dexter Rd. 30 Dexter Rd. 31 Dexter Rd. 31 Dexter Rd. 32 Dexter Rd. 33 Dexter Rd. 34 Dexter Rd. 36 Dexter Rd. 36 Dexter Rd. 37 Dexter Rd. 38 Dexter Rd. 39 Dexter Rd. 30 Dexter Rd. 30 Dexter Rd. 30 Dexter Rd. 30 Dexter Rd. 31 Dexter Rd. 31 Dexter Rd. 32 Dexter Rd. 33 Dexter Rd. 34 Dexter Rd. 36 Dexter Rd. 37 Dexter Rd. 38 Dexter Rd. 39 Dexter Rd. 30 Dexter Rd. 30 Dexter Rd. 30 Dexter Rd. 30 Dexter Rd. 31 Dexter Rd. 31 Dexter Rd. 32 Dexter Rd. 32 Dexter Rd. 33 Dexter Rd. 34 Dexter Rd. 36 Dexter Rd. 37 Dexter Rd. 38	14 Dexter Rd. 15 Dexter Rd. 18 Dexter Rd. 19 Dexter Rd. Colonial Revival 19 Dexter Rd. Gablefront cottage 22 Dexter Rd. Garrison Colonial 28 Dexter Rd. Garrison Colonial 29 Dexter Rd. Garrison Colonial 33 Dexter Rd. Garrison Colonial 33 Dexter Rd. Gablefront cottage 35 Dexter Rd. Gablefront cottage 36 Dexter Rd. Gablefront cottage 37 Dexter Rd. Garrison Colonial 38 Dexter Rd. Garrison Colonial 49 Dexter Rd. Colonial Revival 50 Dexter Rd. Colonial Revival 51 Dexter Rd. Colonial Revival 52 Dexter Rd. Dutch Col. (gambrel front) 53 Dexter Rd. Cape 58 Dexter Rd. Cape 58 Dexter Rd. Cape 63 Dexter Rd. Cape 63 Dexter Rd. Cape 63 Dexter Rd. Cape 64 Eaton Rd. Cape 7 Eaton Rd. Cape 11 Eaton Rd. Cape 12 Eaton Rd. Garrison Cape 20 Eaton Rd. Multi-Level

LEXINGTON

LEXINGTON MANOR

MASSACHUSETTS HISTORICAL COMMISSION 220 MORRISSEY BOULEVARD, BOSTON, MASSACHUSETTS 02125

Area Letter	Form Nos.

ΑU

1727	1 Fuller Rd.	Garrison Colonial	1936
	5 Fuller Rd.		1943
1728	9 Fuller Rd.	Dutch Colonial	1933 (betw. 1927 & 1935)
1729	17 Fuller Rd.	Garrison Colonial	1940
1730	25 Fuller Rd.	Cape	1941
	30 Fuller Rd.		1949
	31 Fuller Rd.	Саре	1946
	36 Fuller Rd.	Саре	1947
	5 Gleason Rd.	Саре	1949
	9 Gleason Rd.	Саре	1941
	13 Gleason Rd.	-	2006
1731	14 Gleason Rd.	Garrison Colonial	c.1940
	16 Gleason Rd.	Brick Cape	1950
	17 Gleason Rd.		c.1990
	21 Gleason Rd.	Ranch	1954
	27 Gleason Rd.	Ranch	c.1950
	31 Gleason Rd.	Ranch	1950
	34 Gleason Rd.	Саре	1956
1732	43 Gleason Rd.	Bungalow (alt.)	c.1930 (betw. 1927 & 1935)
1733	46 Gleason Rd.	Cape	1936
	47 Gleason Rd.	Саре	1946
1734	50 Gleason Rd.	Garrison Colonial	1935
1735	51 Gleason Rd.	Cape	1940
1736	52 Gleason Rd.	Bung./Cottage	1935 (betw. 1927 & 1935)
1737	54 Gleason Rd.	Colonial Revival	c.1930 (betw. 1927 & 1935)
1738	55 Gleason Rd.		c.1970
1739	57 Gleason Rd.	Cape	1937
1740	59 Gleason Rd.	Cape	1939
1741	60 Gleason Rd.	Gambrel Cape	1942
	62 Gleason Rd.	Саре	1954
1742	63 Gleason Rd.	Cottage	c.1920 (by 1927)
1743	65 Gleason Rd.	Craftsman	1928 (betw. 1927 & 1935)
1744	67 Gleason Rd.	Cottage	1936
1745	68 Gleason Rd.	Cottage (alt.)	1936 (by 1927)
	70 Gleason Rd.	Саре	1950
1746	81 Gleason Rd.	Four Square	1928 (betw. 1927 & 1935)
	82 Gleason Rd.	Саре	1952
1747	84 Gleason Rd.	Garrison Colonial?	1934 (betw. 1927 & 1935)
1748	85 Gleason Rd.	Cape	1939
1749	86 Gleason Rd.	Tudor Revival	1935 (betw. 1927 & 1935)
1750	87 Gleason Rd.	Bungalow (alt.)	c.1920 (by 1927)
1751	90 Gleason Rd.	Garrison Colonial	1938
1752	91 Gleason Rd.	Colonial Revival	1933 (betw. 1927 & 1935)
1753	93 Gleason Rd.	Cape	c.1935

LEXINGTON

LEXINGTON MANOR

Area Letter Form Nos.

	AU			
--	----	--	--	--

1754	94 Gleason Rd.	Colonial Revival	1921 (by 1927)
1755	95 Gleason Rd.	Garrison Colonial	1941
	99 Gleason Rd.	Саре	1955
	100 Gleason Rd.	Саре	1943
1756	102 Gleason Rd.	Brick	1930
	103 Gleason Rd.	Cape	1945
	105 Gleason Rd.	Colonial Revival	2000
	106 Gleason Rd.	Colonial Revival	1949?
	12 Harding Rd.	Ranch	1947
1757	14 Harding Rd.	Dutch Colonial	1930 (betw. 1927 & 1935)
1758	15 Harding Rd.	Colonial Revival	1942
1759	20 Harding Rd.	Cape	c.1940
1760	25 Harding Rd.	Cottage	1923 (by 1927)
1761	27 Harding Rd.	Dutch Colonial	1926 (by 1927)
1762	28 Harding Rd.	Colonial Revival	c.1930 (betw. 1927 & 1935)
1763	29 Harding Rd.	Brick Cape	1940
1764	30 Harding Rd.	Dutch Colonial	1929 (betw. 1927 & 1935)
1765	31 Harding Rd.		1940
	34 Harding Rd.		2003
1766	35 Harding Rd.	Colonial Revival	1927 (betw. 1927 & 1935)
1767	37 Harding Rd.	Colonial Revival	c.1920 (by 1927)
1768	40 Harding Rd.	Dutch Colonial	1931 (betw. 1927 & 1935)
1769	41 Harding Rd.		1926 (by 1927)
	42 Harding Rd.		1973
	43 Harding Rd.	Garrison Colonial	1965
	44 Harding Rd.	Garrison Colonial	1966
1770	45 Harding Rd.	Bungalow	1925 (by 1927)
1061	46 Harding Rd.	Four Square	1925
1771	47 Harding Rd.	Dutch Colonial	1929 (betw. 1927 & 1935)
1772	48 Harding Rd.	Colonial Revival	1930 (betw. 1927 & 1935)
1773	51 Harding Rd.		1921
	52 Harding Rd.	Саре	1951
1774	53 Harding Rd.	Cape	1931
1775	54 Harding Rd.	Dutch Colonial	1930 (betw. 1927 & 1935)
1776	55 Harding Rd.	Cape	1936
1777	56 Harding Rd.	Cape	1946
1778	57 Harding Rd.	Cape	1940
	58 Harding Rd.		1947
	59 Harding Rd.	Саре	1957
1779	60 Harding Rd.	Four Square	1927 (by 1927)
	61 Harding Rd.	Саре	1952
1780	62 Harding Rd.	Colonial Revival	1927 (by 1927)
1781	63 Harding Rd.	Cape	1956
1782	64 Harding Rd.	Cape	1949

LEXINGTON

LEXINGTON MANOR

Area L	etter	Form	Nos.	

AU	

	65 Harding Rd.		2003
	66 Harding Rd.	Саре	1951
	67 Harding Rd.	Cupe	1948
	68 Harding Rd.	Cape	1951
	69 Harding Rd.	Саре	1950
	70 Harding Rd.	Cupe	1950
	76 Harding Rd.	Ranch	1950
	78 Harding Rd.	Cape	1951
	6 Nichols Rd.	Саре	1954
	7 Nichols Rd.	Саре	1960
	8 Nichols Rd.	Саре	1951
1783	9 Nichols Rd.	Bungalow	1927
1705	11 Nichols Rd.	Col. Revival	1950
	14 Nichols Rd.	Coi. Kevivai	1991
	15 Nichols Rd.	Col Day	
	15 Nichols Ra. 16 Nichols Rd.	Col. Rev. Brick Col.	1948 1945
1704			
1784	17 Nichols Rd.	Cape	1941
	20 Nichols Rd.	Garrison Col.	1967
1505	21 Nichols Rd.	Col. Rev.	1952
1785	2 Preston Rd.	Dutch Colonial	1928
	3 Preston Rd.	Ranch	1948
4=0.6	6 Preston Rd.	Cape	1946
1786	7 Preston Rd.	Craftsman Colonial	1926
1787	9 Preston Rd.	Cape	1941
	10 Preston Rd.	Col. Revival (alt.)	1952
	11 Preston Rd.	Cape	1949
	15 Preston Rd.	Cape	1953
	17 Preston Rd.	Ranch	1952
	18 Preston Rd.	Contemporary	1955
	21 Preston Rd.	Garrison Col.	1950
	24 Preston Rd.	Ranch	1945
		(1-1	1 1051
	25 Preston Rd.	Colonial	1951
	26 Preston Rd.	Garrison Col.	1947
	26 Preston Rd. 30 Preston Rd.	Garrison Col. Garrison Col.	1947 1948
	26 Preston Rd. 30 Preston Rd. 31 Preston Rd.	Garrison Col.	1947 1948 1949
	26 Preston Rd. 30 Preston Rd. 31 Preston Rd. 35 Preston Rd.	Garrison Col. Garrison Col. Ranch	1947 1948 1949 2000
1788	26 Preston Rd. 30 Preston Rd. 31 Preston Rd. 35 Preston Rd. 37 Preston Rd.	Garrison Col. Garrison Col. Ranch Colonial	1947 1948 1949 2000 1940
	26 Preston Rd. 30 Preston Rd. 31 Preston Rd. 35 Preston Rd. 37 Preston Rd. 39 Preston Rd.	Garrison Col. Garrison Col. Ranch Colonial Colonial	1947 1948 1949 2000 1940 1947
1788 1789	26 Preston Rd. 30 Preston Rd. 31 Preston Rd. 35 Preston Rd. 37 Preston Rd. 39 Preston Rd. 40 Preston Rd.	Garrison Col. Garrison Col. Ranch Colonial Colonial Colonial	1947 1948 1949 2000 1940 1947 1938
1789	26 Preston Rd. 30 Preston Rd. 31 Preston Rd. 35 Preston Rd. 37 Preston Rd. 39 Preston Rd. 40 Preston Rd.	Garrison Col. Garrison Col. Ranch Colonial Colonial Colonial Cape	1947 1948 1949 2000 1940 1947 1938 1949
1789 1790	26 Preston Rd. 30 Preston Rd. 31 Preston Rd. 35 Preston Rd. 37 Preston Rd. 39 Preston Rd. 40 Preston Rd. 41 Preston Rd. 20 Simonds Rd.	Garrison Col. Garrison Col. Ranch Colonial Colonial Colonial	1947 1948 1949 2000 1940 1947 1938 1949 1921 (by 1927)
1789	26 Preston Rd. 30 Preston Rd. 31 Preston Rd. 35 Preston Rd. 37 Preston Rd. 39 Preston Rd. 40 Preston Rd.	Garrison Col. Garrison Col. Ranch Colonial Colonial Colonial Cape	1947 1948 1949 2000 1940 1947 1938 1949
1789 1790	26 Preston Rd. 30 Preston Rd. 31 Preston Rd. 35 Preston Rd. 37 Preston Rd. 39 Preston Rd. 40 Preston Rd. 41 Preston Rd. 20 Simonds Rd.	Garrison Col. Garrison Col. Ranch Colonial Colonial Colonial Cape Bungalow	1947 1948 1949 2000 1940 1947 1938 1949 1921 (by 1927)

LEXINGTON

LEXINGTON MANOR

MASSACHUSETTS HISTORICAL COMMISSION 220 MORRISSEY BOULEVARD, BOSTON, MASSACHUSETTS 02125

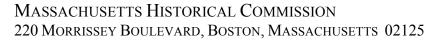
Area Letter	Form Nos.

ΑU

1794	53 Simonds Rd.	Dutch Colonial	1924 (by 1927)
1795	54 Simonds Rd.	Dutch Colonial	1921 (by 1927)
	61 Simonds Rd.		c.1970
	62 Simonds Rd.		1945
	66 Simonds Rd.	Саре	1953
	67 Simonds Rd.	Саре	1949
	70 Simonds Rd.	Colonial Revival	1948
1796	74 Simonds Rd.	Bungalow	1931 (betw. 1927 & 1935)
1797	75 Simonds Rd.	Tudor Revival	1928 (betw. 1927 & 1935)
1798	78 Simonds Rd.	Dutch Colonial	1931 (betw. 1927 & 1935)
1799	82 Simonds Rd.	Four Square	1921 (by 1927)
	83 Simonds Rd.	Ranch	1951
1800	87 Simonds Rd.	Colonial Revival	1931 (betw. 1927 & 1935)
1801	88 Simonds Rd.	Cape	1931
	90 Simonds Rd.	Garrison Colonial	1985
1802	91 Simonds Rd.	Garrison Colonial	1932
1803	95 Simonds Rd.	Colonial Revival	1934
1804	100 Simonds Rd.	Colonial Revival	1932
1805	103 Simonds Rd.	Colonial Revival	1939
1806	104 Simonds Rd.	Gambrel Cape	1942
1807	105 Simonds Rd.	Garrison Colonial	1934
1808	107 Simonds Rd.	Cape	1941
	108 Simonds Rd.	Garrison Colonial	1952
1809	109 Simonds Rd.	Cape	1942
	110 Simonds Rd.	Ranch	1958
	119 Simonds Rd.		1958
	120 Simonds Rd.	Ranch	1958
	127 Simonds Rd.	Cape	1946
	128 Simonds Rd.	Ranch	1956
	135 Simonds Rd.	Cape	1947
	138 Simonds Rd.	Colonial Revival	1943
	139 Simonds Rd.		1953
	144 Simonds Rd.	Саре	1953
1810	152 Simonds Rd.	Tudor Revival	1920
1811	3 Williams Road	Dutch Colonial	By 1935
1812	10 Williams Road	Craftsman	1928

Sources of information for estimated dates: Assessors' estimates, Sanborn Insurance maps, 1942 Town Directory, visual inspection.

Area Letter Form Nos.





37 Bertwell Road



12 Eaton Road



25 Harding Road

220 Morrissey Boulevard, Boston, Massachusetts 02125

MASSACHUSETTS HISTORICAL COMMISSION

LEXINGTON MANOR

Area Letter Form Nos.

AU



293 Bedford Street



54 Simonds Road



81 Gleason Road

Area Letter Form Nos.

AU	



65 Gleason Road



75 Bertwell Road



46 Harding Road

Area Letter Form Nos.

\sim	

MASSACHUSETTS HISTORICAL COMMISSION 220 Morrissey Boulevard, Boston, Massachusetts 02125



100 Simonds Rd.



97 Blake Road



7 Dexter Road