Characteristics

- Trail accessible from Revere St
- Emergency vehicle access directly from Revere Street

4' VEGETATED BUFFER

11' WIDE

SPACE

PARK SIGN ADA PARKING

GATE TO RESTRICT

ACCESS

UNWANTED VEHICLE

PROPERTYLINE

- Smaller gate restricts vehicles, but is more pedestrian-friendly
- Footpath provides additional point of access onto the trail

22' DRIVEWAY AND -MANEUVERING AISLE

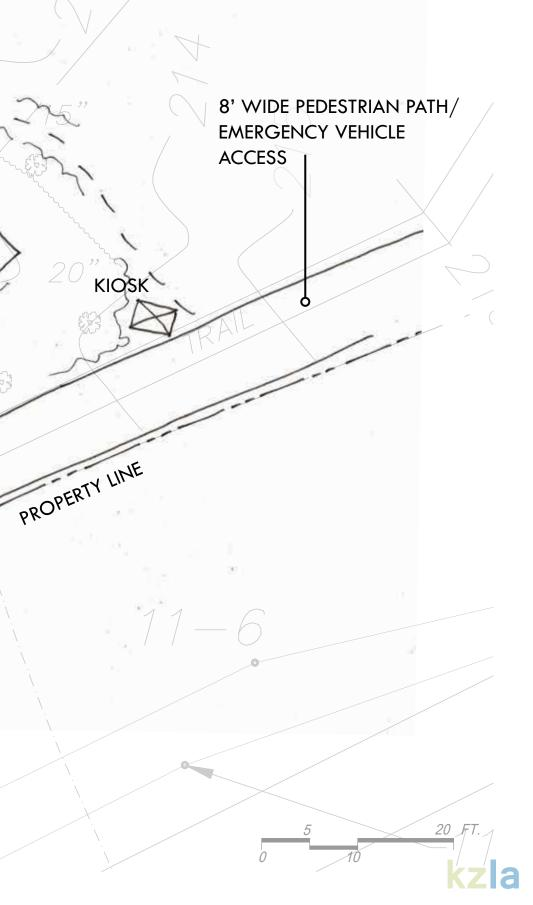
ACCESSIBLE AISLE AND TRAIL

Parking/Entrance Revised Concept A

TOWN OF LEXINGTON: PARKER MEADOW CONSERVATION AREA

LIMIT OF 200' RIVERFRONT AREA

WOODLAND



Characteristics

- Trail accessible from Revere St
- 5' wide path meets sidewalk at **Revere Street**
- Trail expands to 8' wide after ADA access aisle
- Emergency vehicle access is shared with ADA access aisle

4' VEGETATED

• Only one curb cut needed

BUFFER

22' DRIVEWAY AND MANEUVERING AISLE

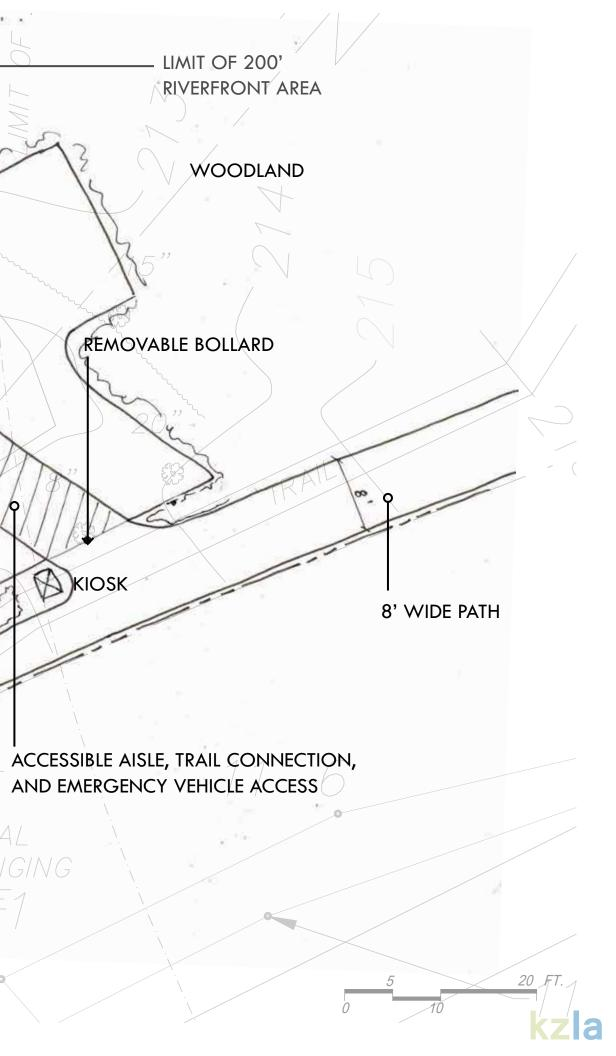
Parking/Entrance Revised Concept B **TOWN OF LEXINGTON: PARKER MEADOW CONSERVATION AREA**

PARK

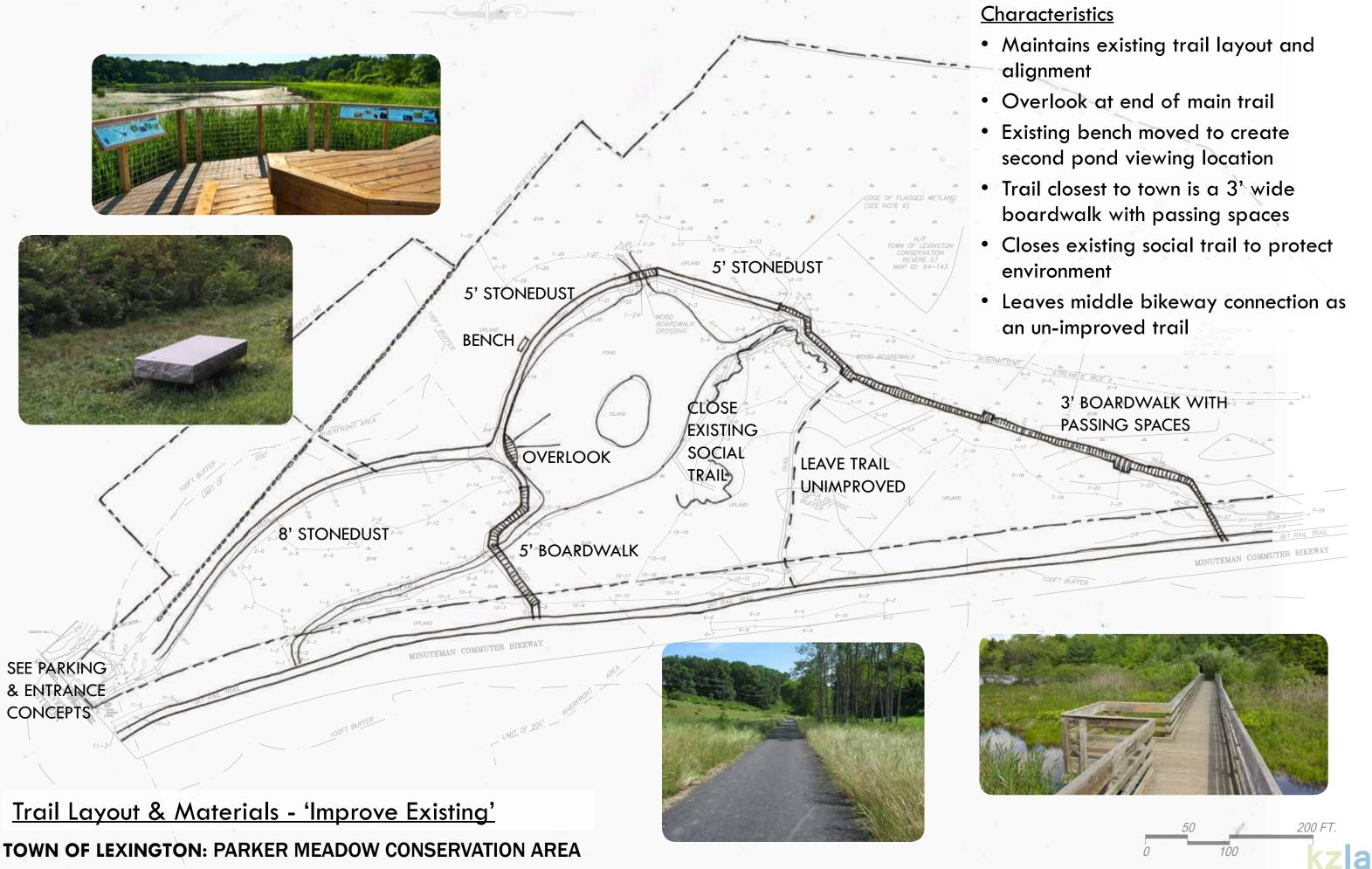
SIGN

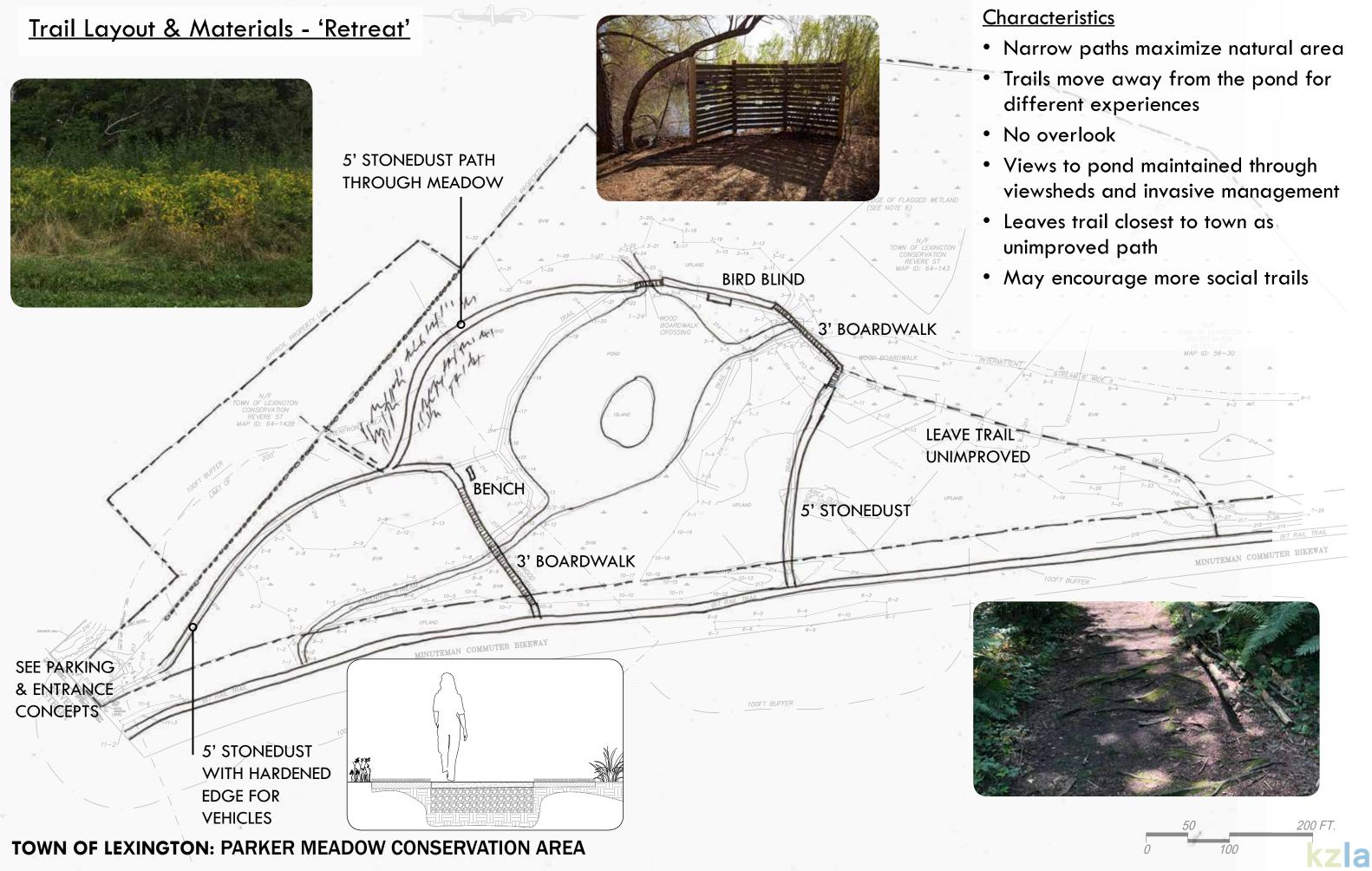
5' WIDE

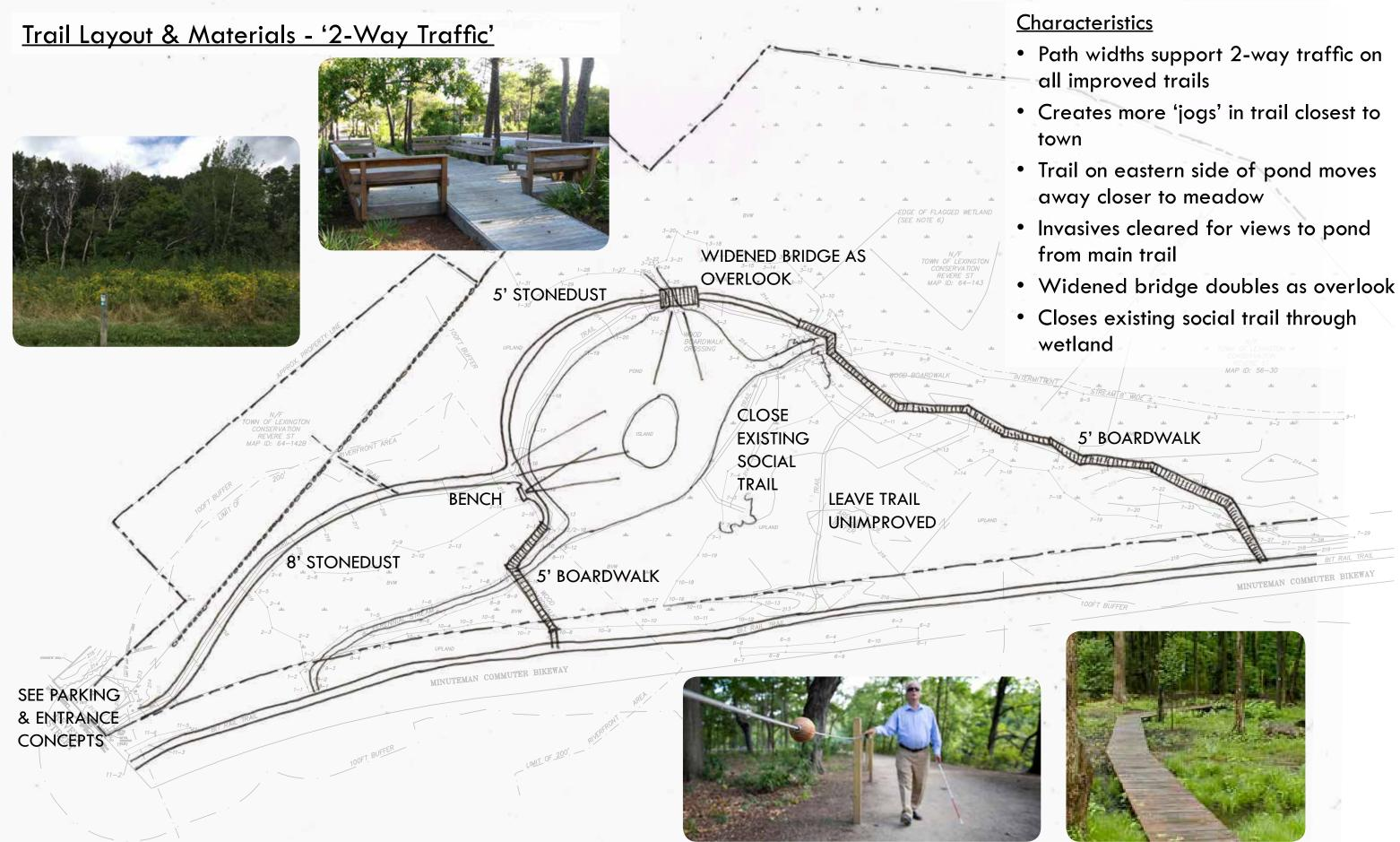
PEDESTRIAN PATH



KIOSK







TOWN OF LEXINGTON: PARKER MEADOW CONSERVATION AREA

100

